







THE NEIGHBORHOOD







VELCOME TO DOWNTOWN CETY











SIZE

995 SF

Located on Grove St between Grand St and Regent St.

CEILING HEIGHT

15 FT

FRONTAGE

20 FT on Grove St.

ASKING RENT

Upon Request

RENT TYPE

NNN

AVAILABLE

Spring 2024

NEIGHBORING TENANTS

























PEDESTRIAN PLAZA - 4 BLOCKS AWAY



GROVE ST PATH - 4 BLOCKS AWAY



LIGHT RAIL - 1/2 BIOCK AWAY

FERRY - 3 BLOCKS AWAY





TRANSPORTATION

WALK SCORE

97

BIKE SCORE

64

TRANSIT SCORE

83

PATH STATION DAILY RIDERSHIP

46,865 YTD AVG RIDERSHIP

FERRY TERMINALS

PAULUS HOOK HARBORSIDE

LIGHT RAIL

Just two blocks from two light rail stops Regent St & Marin Blvd - the light rail connects Bayonne, Jersey City, Hoboken, Weehawken, Union City, and North Bergen



20 MIN

NEWARK NY







28 MIN

22 MIN


LAGUARDIA


51 MIN

JFK

1 HR

INTERIOR PHOTOS



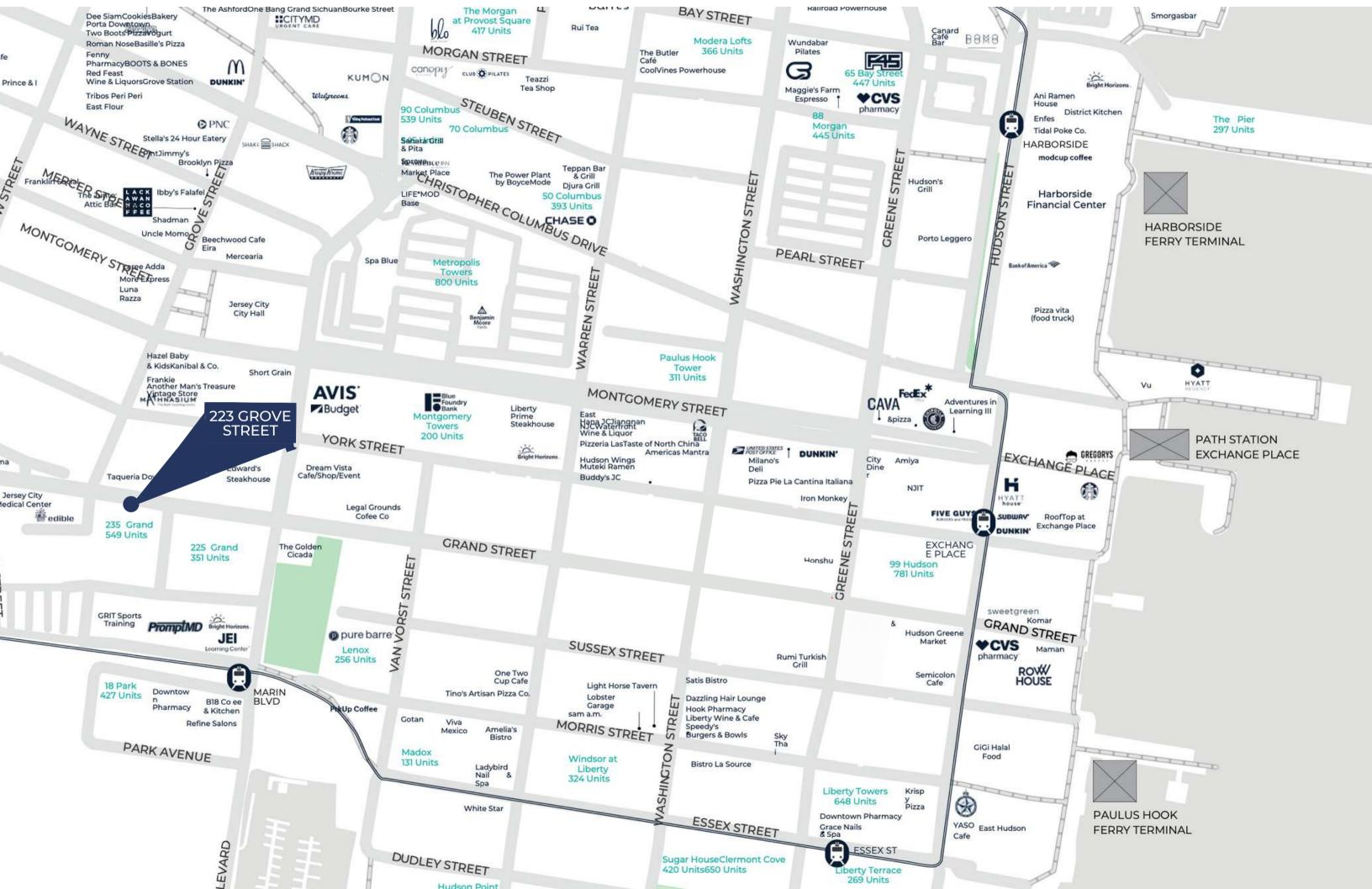


** APPROVED FOR MEZZANINE**

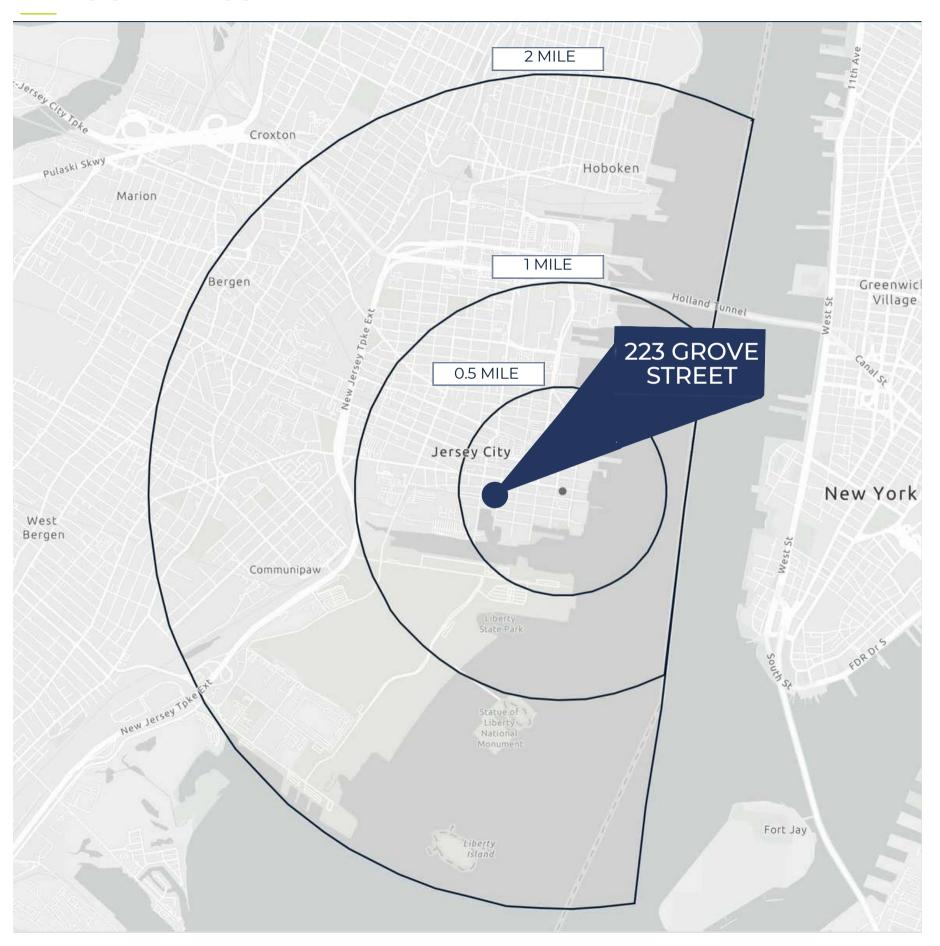


FLOOR PLAN





DEMOGRAPHICS



.5 MILE RADIUS

POPULATION TOTAL BUSINESSES

31,977 922

HOUSEHOLDS TOTAL EMPLOYEES

16,382 33,399

MEDIAN AGE TOTAL DAYTIME POPULATION

36.5 44,375

COLLEGE GRADUATES (Bachelor's AVERAGE HOUSEHOLD INCOME

+) 23,138 - 89% \$260,286

1 MILE RADIUS* (excludes NYC)

POPULATION TOTAL BUSINESSES

64,478 2,026

HOUSEHOLDS TOTAL EMPLOYEES

32,564 64,371

MEDIAN AGE TOTAL DAYTIME POPULATION

36.2 86,589

COLLEGE GRADUATES (Bachelor's AVERAGE HOUSEHOLD INCOME

+) 45,134 - 86% \$232,050

2 MILE RADIUS* (excludes NYC)

POPULATION TOTAL BUSINESSES

164,965 5,247

HOUSEHOLDS TOTAL EMPLOYEES

77,813

MEDIAN AGE TOTAL DAYTIME POPULATION

35.8 186,886

COLLEGE GRADUATES (Bachelor's AVERAGE HOUSEHOLD INCOME

+) 92,835 - 73% \$183,872

*2024 estimates

CONTACT EXCLUSIVE AGENT

BOBBY ANTONICELLO JR. bobby@gridrealestate.biz
C: 551.795.2836 | O: 201.300.6489



201 Marin Blvd, Unit 106 Jersey City, NJ 07302

Please visit us at gridrealestate.biz for more information